Leoni Meadows Address

6100 Leoni Road Grizzly Flats, CA 95636

Phone Number

530.626.3610

Travel time to Leoni Meadows from the Sacramento International Airport

Approximately 3 hours

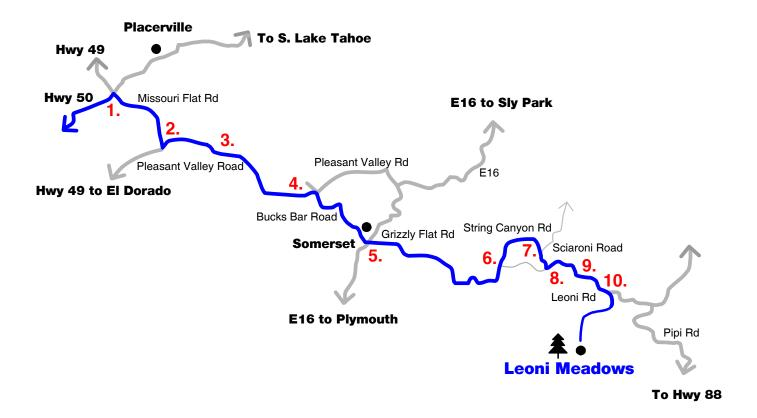
Distance to Leoni Meadows from Roseville 65 miles one way

Directions to Leoni Meadows

Driving east from Sacramento, or west from South Lake Tahoe, on Hwy 50:

- 1. Take the Missouri Flat exit (just west of Placerville) and go south 1.7 miles to Pleasant Valley Road.
- 2. Turn left on Pleasant Valley Road and go east.
- 3. You will pass a gas station about 0.7 miles from the junction of Missouri Flat Road and Pleasant Valley Road. This is the last gas station along the route to Leoni Meadows, which is about 26 miles away.
- 4. Continue on Pleasant Valley Road for another 4.7 miles until you reach Bucks Bar Road. Turn right on Bucks Bar Road and go southeast for 5 miles to the town of Somerset (intersection with E16).
- 5. Continue straight ahead at the stop sign. The road name changes to Grizzly Flats Road.
- 6. After 8.6 miles, stay to the left. The road name changes to String Canyon Road.
- 7. Go another 3.6 miles to a stop sign. Turn right onto Sciaroni Road and then go 0.3 miles to the "T" intersection.
- 8. At the "T" intersection, turn left onto Grizzly Flat Road. (Near the intersection, a green road sign points the way to Leoni Meadows).
- 9. Grizzly Flat Road narrows to one lane for 1/4 mile. At the bottom of the hill, keep left. This is Leoni Road.
- 10. Go 3 miles until you reach a large wooden Leoni Meadows sign.
- 11. Turn right and go 1 mile, past the cattle guard and staff houses. The Leoni Lodge will be on your left.


Road Map



1. Missouri Flat Road Exit

From Sacramento, drive east on Highway 50 toward Placerville. Just west of Placerville is Missouri Flat Road. Exit the freeway and **turn right** (south). Leoni Meadows is about 30 miles from this point. (Set your odometer here and track your mileage.)





2. Missouri Flat Road and Pleasant Valley Road

Two miles from Highway 50 **turn left** onto Pleasant Valley Road. (You are now at 2 of 30 miles.)



3. Last Gas Station

This gas station is about 0.7 miles from the junction of Missouri Flat Road and Pleasant Valley Road. This is the **last gas station** along the route to Leoni Meadows which is about 26 miles away. (2.7 of 30 miles)



4. Bucks Bar Road and Pleasant Valley Road

Turn right onto Bucks Bar Road.

(7.4 of 30 miles)



5. Somerset

After stopping at the stop sign, **continue straight ahead**. The road name changes here to Grizzly Flat Road. (12.4 of 30 miles)




6. Grizzly Flat Road and String Canyon Road

Stay to the left, following the yellow lines. Here the name of the road changes to String Canyon Road. Grizzly Flat Road continues to the right. (21 of 30 miles)



7. Grizzly Flat Post Office and Sciaroni Road

Turn right at the stop sign onto Sciaroni Road. The building across the intersection is the Grizzly Flat Post Office. (24.6 of 30 miles)



8. Sciaroni Road and Grizzly Flat Road

Turn left back onto Grizzly Flat Road. Notice the small green sign just before the stop sign. It points you in the direction of Leoni Meadows. (24.9 of 30 miles)



9. Grizzly Flat Road

Stay to the left. Yes, the road becomes one lane at this point. Continue on and you will be back on a two lane road in about 0.3 of a mile. Continue keeping left.

(25.2 of 30 miles)





10. Leoni Meadows Driveway

Turn right and drive for about 1 mile to the main gate. Drive on through and continue to the Leoni Lodge.



Reverse Directions Leoni Meadows to Highway 50

1. Grizzly Flat Road

From the Leoni Meadows driveway, **turn left** onto Leoni Road. When you reach the curve shown below (at 4.8 of 30 miles), **keep to the right** (staying on the pavement). The road becomes one lane at this point.



2. Sciaroni Road and Grizzly Flat Road

After you leave the one-lane section of road, **turn right** onto Sciaroni Road. (5.1 of 30 miles)



3. Grizzly Flat Post Office and Sciaroni Road

Turn left onto String Canyon Road. Notice the sign just before the intersection that points to Somerset. Follow it. (5.4 of 30 miles)



4. Somerset

After stopping at the stop sign, **continue straight ahead**. (17.6 of 30 miles)



5. Bucks Bar Road and Pleasant Valley Road

Turn left onto Pleasant Valley Road. (23.6 of 30 miles)



6. Missouri Flat Road and Pleasant Valley Road

Turn right onto Missouri Flat Road. The entrance to Highway 50 is two miles from this point.

